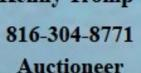
# LAND AUCTION



193+/- Acres 183 +/- Tillable June 4, 2015 @ 1:00 pm LOCATION:



Pilot Grove Community Center Pilot Grove, Missouri 65776



**Dirk Talley** 

913-231-0098

TALLEY ASSOCIATES AUCCICES SERVICES

## Terms and Conditions:

-10% of the total contract price will be due immediately upon closing of the auction as earnest money in the form of personal check, cashier's check, or business check and is non-refundable. -BIDDING IS NOT CONTINGENT UPON FINANCING.

-Closing shall take place on or before 30 days after the auction.

- -Possession delivered upon closing.
- -Taxes will be prorated to the day of closing.
- -No buyer's premium shall be charged.



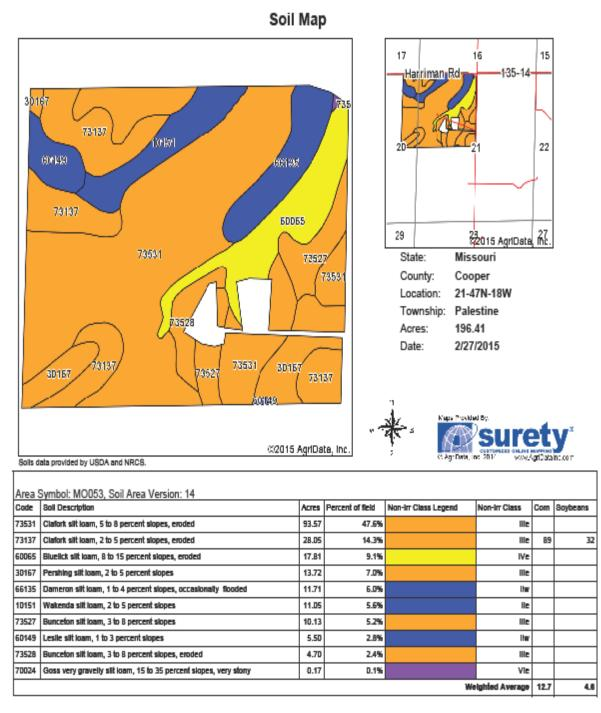
## PROPERTY CAN BE PURCHASED PRIOR TO AUCTION

# Aerial Map



Field borders provided by Farm Service Agency as of 5/21/2008. Aerial photography provided by Aerial Photography Field Office.

2/27/2015



Area Symbol: MO053, Soll Area Version: 14

Solis data provided by USDA and NRCS.





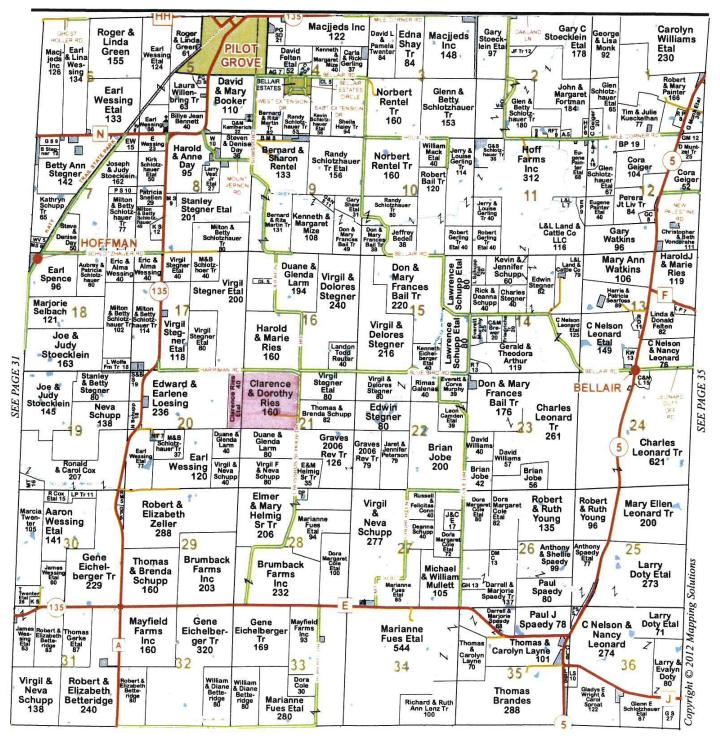
### **Kenneth Tromp**

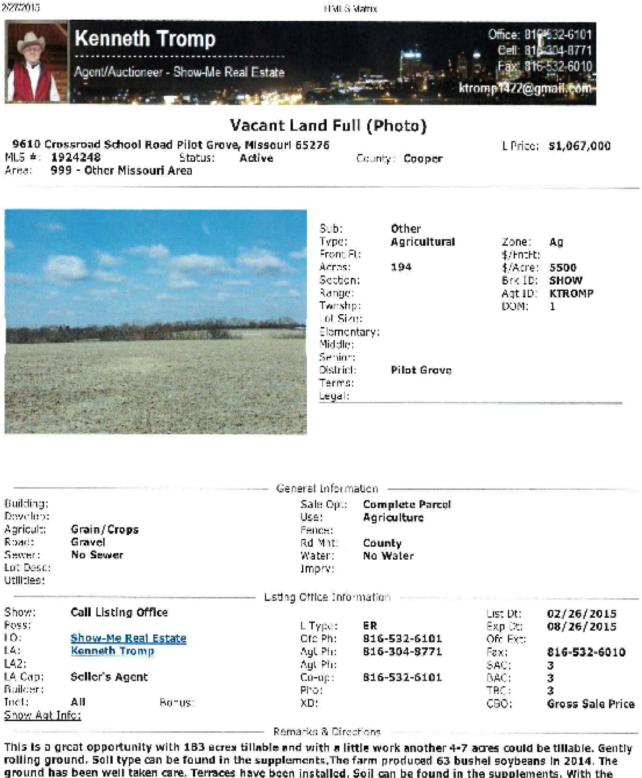
Agent/Auctioneer 1101 S 169 Hwy

Smithville, MO 64089

816-304-8771

www.smithvillehomesearch.com





rolling ground. Soil type can be found in the supplements. The farm produced 63 bushel soybeans in 2014. The ground has been well taken care. Terraces have been installed. Soil can be found in the supplements. With the current renter it has good ROI. The home and approximately 6 acres is not included, farm ground only. It will be surveyed off leaving the 194 +/- farm ground.

#### Dir: I 70 Pilot Grove Exit S to Harriman Rd to property on right, Sign is on corner of property Add Rmk: Add Dir:

Additional Information Phase: Amp: Volts: Phone: Till Acres: 183 Flooc: No Mineral: Topo: Crops: Soil: Vege: Equip: Lake: Restrict: HOA Intl: Docs: Oth Bldc: Barns: Owners: City Limits: Streels:

#### The principal Professionan Street